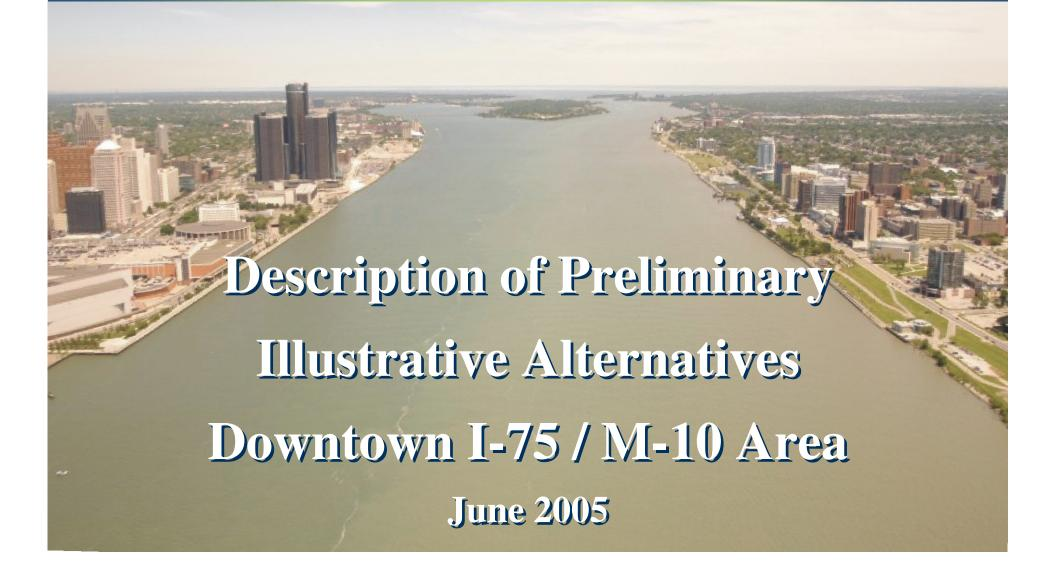
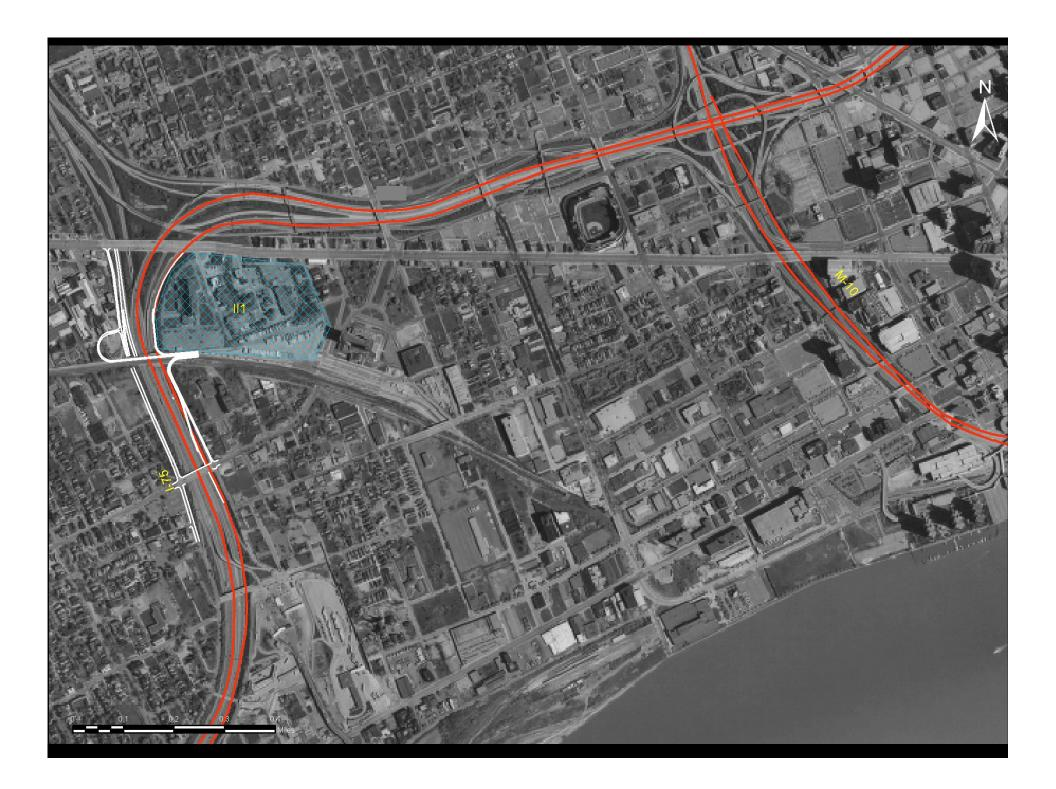
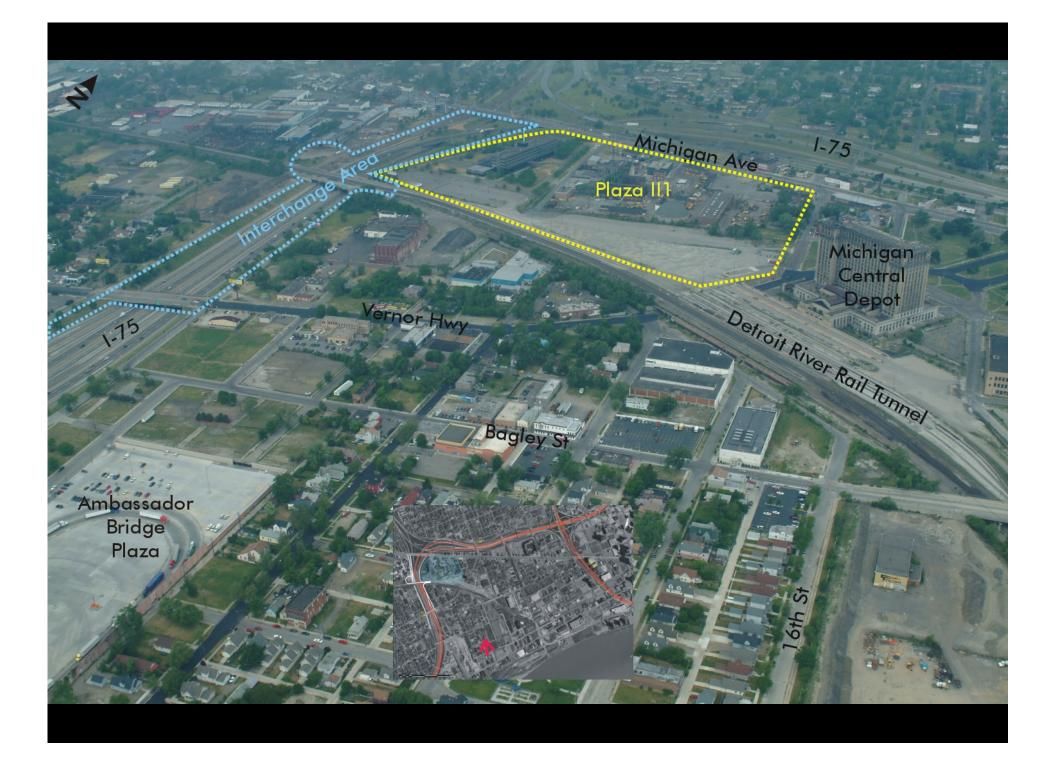
### The Detroit River International Crossing Study





II1: Michigan Ave / I-75





### 1)17th Street





3 Vacant building



4 Vacant building







7 Commercial building



11-1 1-75 MICHIGAN AVE

RAIL ROAD TRACKS

### 8 Vacant building



1-T5 Freeway



### MICHIGAN AVE/I-75 II-1 - POTENTIAL PLAZA SITE

DETROIT RIVER INTERNATIONAL CROSSING

Location: Southeast comer of 1-75 and Michigan Avenue; City of Detroit

Plaza Size: Approximately 38 acres

This site consists of several vacant industrial buildings. It is also the site of United Community Hospital and the Macomb Palyst. It is bordered by mill lines on the east, I-75 to the south, and Michigan Avenue on the west. Rosewet Palis is close to its northern boundary line. This site also contains the mill turnel to Canada.





Potential Proposed Plaza Site

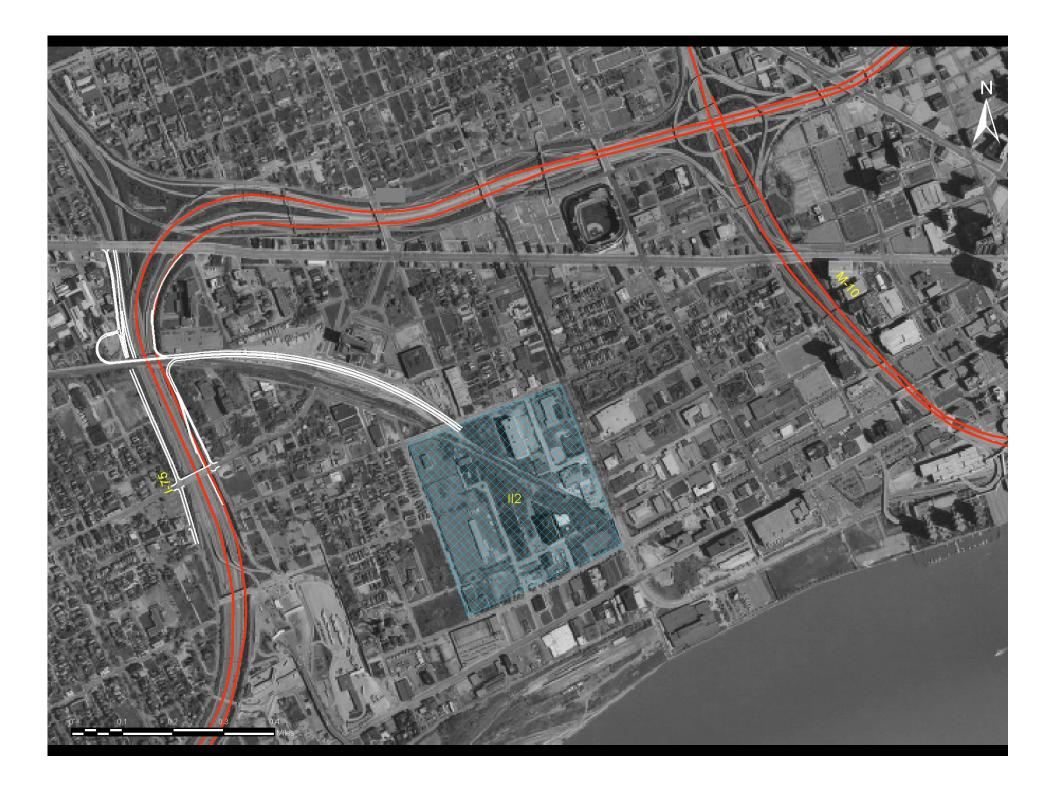
В	Banks	P Parks
FA	Federal	SEN Senior Services
L	Laundromat	AA Avoidance Area
М	Museum	CTYH City Hall
PW	Places of Worship	HMLS Homeless Shelter
SHOP	Shopping	MED Medical Facility
TPP	Third Party Places	PS Police Station
CEM	Cemetery	SC School
FS	Fire Stations	OA Opportunity Area
LB	Library	




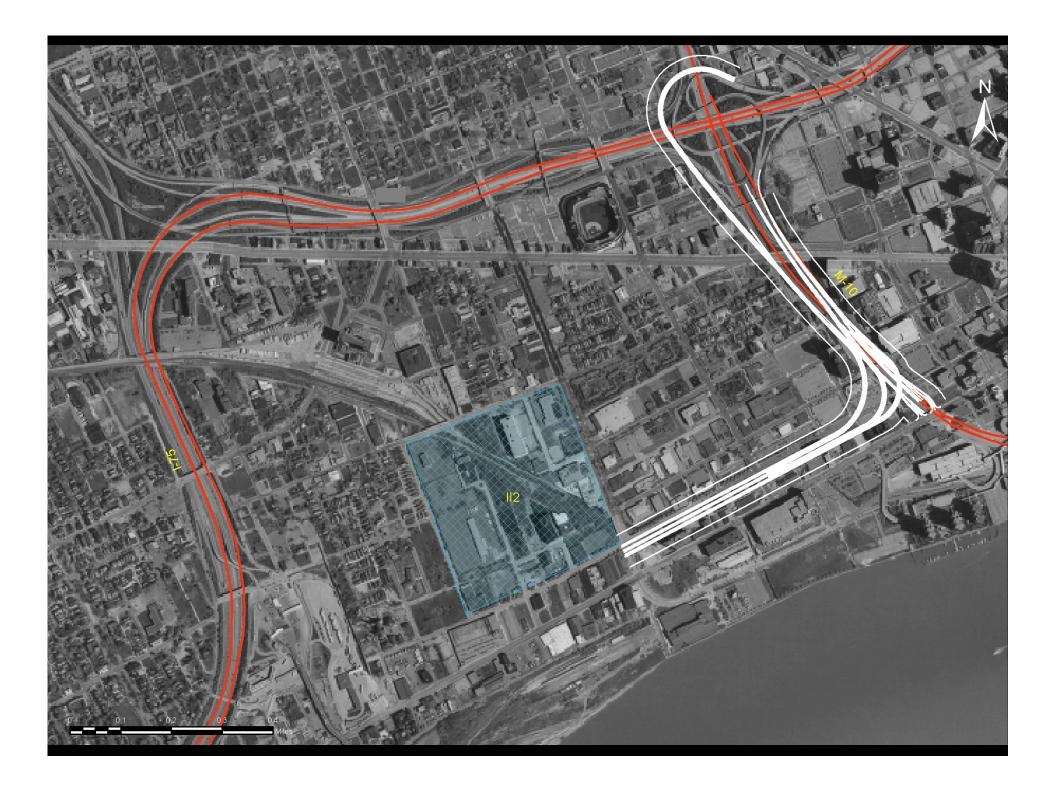


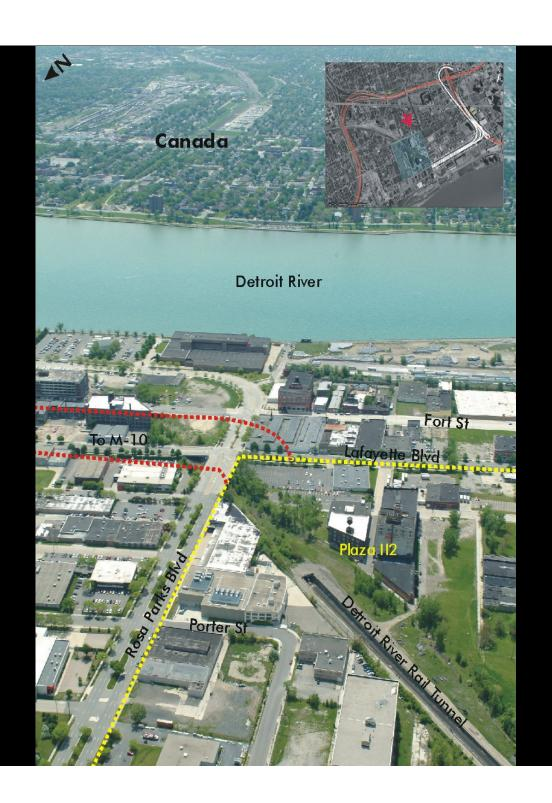


# II2: Rosa Parks Blvd / Bagley St









### American Steel Company



















### ROSA PARKS BLVD/ BAGLEY STREET

II-2 - POTENTIAL PLAZA SITE

DETROIT RIVER INTERNATIONAL CROSSING

Location: South of Rosa Parks Blvd, East of Bagley Street, West of Lafayetter Blvd, North of 16th STreet; City of Detroit

Plaza Size: Approximately 73 acres

This site consists of several vacant industrial structures and some active industrial buildings. To the west of the site is the St. Arme's Neighborhood with several renovated houses. The site of the American Steel Company is included in this area. West of Laffayette Street is a building housing Community Mental Health Services.





B	Sanks	P	Parks
FA	Federal	SEN	Senior Services
L	Laundomst	AA	Ardidance Area
M	Museum	CTYH	City Hall

Potential Proposed Plaza Site

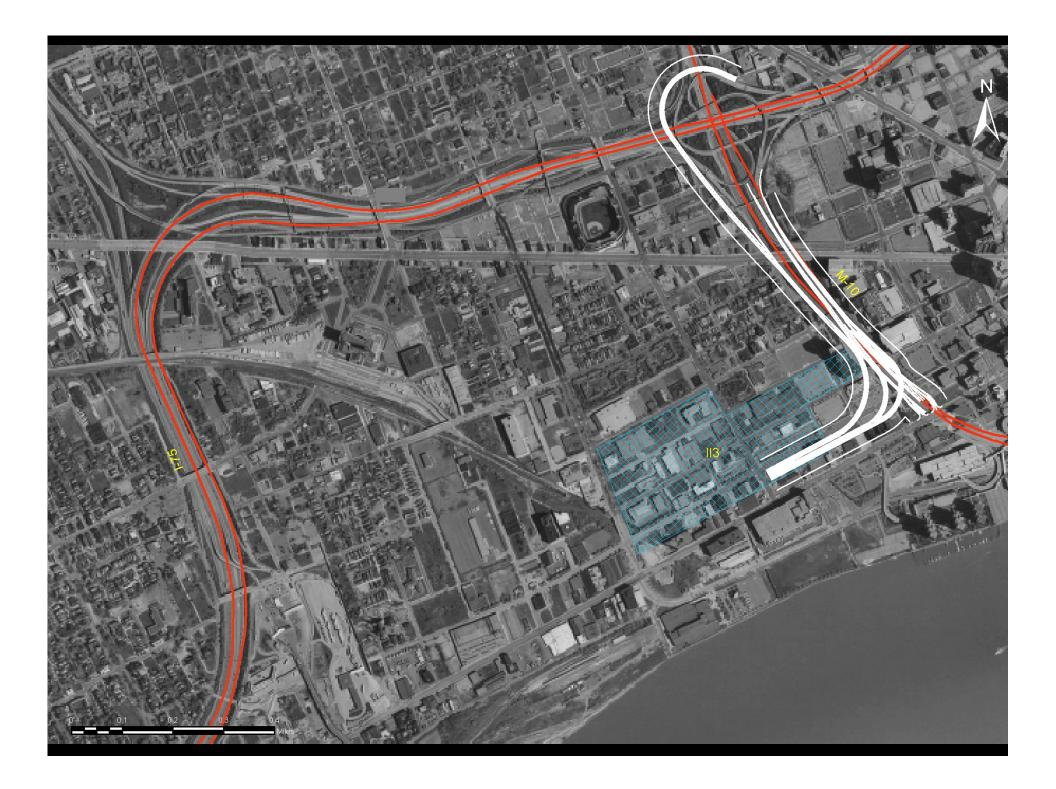
FS Fire Stations OA Opportunity Area

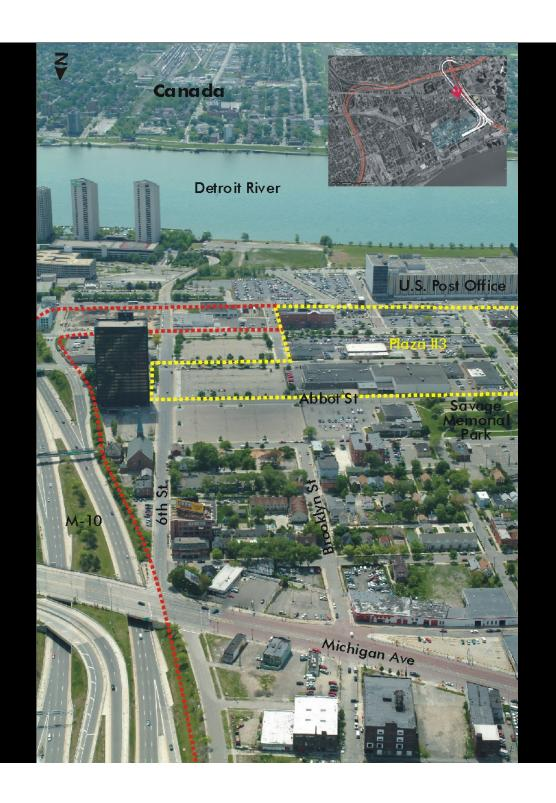
LB Library





## II3: Rosa Parks Blvd / Porter St







### ①Lufayete Boulevard



















### ROSA PARKS BLVD/ PORTER STREET

II-3 - POTENTIAL PLAZA SITE

DETROIT RIVER INTERNATIONAL CROSSING

Location: East of Rosa Parks Blvd, North of Fort Street, south of Porter Street, West of Us-10; City of Detroit

Plaza Size: Approximately 63 acres

This site consists of several occupied government office and commercial buildings along with some vacant office and commercial buildings. Among the occupied office buildings are MD OT and American Ambulance. South of Fort Street is a United States Postal Facility and parking lots serving existing businesses. North of the site are additional occupied office and commercial buildings.



Potential Proposed Plaza Site



LEGEND

B Banks
FA Federal

L Laundromat
M Museum
PW Places of Worship

SHOP Shopping
The Party Places
CEM Cemetery
FS Fire Stations

FS Fire Stations
LB Library



CTYH City Hall
HMLS Homeless Shelter
MED Medical Facility
PS Police Station

SC School
OA Opportunity Area



10 Commercial / Industrial building



### **Existing Plaza**

